#### **JUNE 2022**

## PUBLIC SAFETY/GENERAL GOVERNMENT COMMITTEE MEETING AGENDA

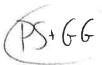
#### **NEW BUSINESS**

- 1 ADA Accessible Parking Mayor Noble
- 2 Riverview Baptist Church Parking Alderman Schabot
- 3 ADA Accessible Parking President Shaut
- 4 No Parking request Alderwoman Muhammad

#### **OLD BUSINESS**

- 1 Stop Sign request- Alderman Davis
- 2 Broadway Cycle Track- Alderman Hirsch
- 3 Golden Hill Update- John Schultheis

# CITY OF KINGSTON Office of the Mayor



Steven T. Noble Mayor



June 3rd, 2022

Honorable Andrea Shaut President/Alderman-at-Large Kingston Common Council 420 Broadway Kingston, NY 12401

Re: ADA Accessible Spot 115 Green St.

Dear President Shaut,

I am requesting that an ADA accessible spot be places near the front of 115 Green Street. A local business at this location has an employee that has experienced difficulty finding parking nearby.

Thank you in advance for your consideration. If you have any further questions, please do not hesitate to contact me.

Respectfully submitted,

Steven T. Noble

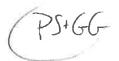
Mayor

STN:rjv

#### THE CITY OF KINGSTON COMMON COUNCIL

#### PUBLIC SAFETY/GENERAL GOVERNMENT COMMITTEE REPORT

DEPARTMENT: MAYOR	DATE:		
Description:			
REQUEST FOR ADA ACCESSIBLE PARKING SP	OT AT 115 GREEN ST		
Signature:	_		
Signature.			
		_	
Motion by		Luna	
Seconded by	<u>Committee Vote</u>	YES	NO
Action Required:	T Davis Chairman		
	Tony Davis, Chairman		
SEQRA Decision;	Barbara Hill, Ward 1		
Type I Action Type II Action Unlisted Action	N: 124		
Negative Declaration of Environmental Significance:	Naimah Muhammad, Ward 5		
Conditioned Negative Declaration:	Michael Olivieri, Ward 7		
Seek Lead Agency Status:			
Positive Declaration of Environmental Significance:	Michele Hirsch, Ward 9		
		1 1	



From:

Shaut, Andrea

Sent:

Friday, May 27, 2022 5:56 PM

To:

Tinti, Elisa

Subject:

FW: Riverview Baptist Church

Follow Up Flag: Flag Status:

Follow up Flagged

Elisa,

Can you please add this to my communications folder?

Thank you, Andrea

From: Schabot, Steven

Sent: Thursday, May 26, 2022 4:17 PM

To: Shaut, Andrea <ashaut@kingston-ny.gov>

Cc: Davis, Tony <tdavis@kingston-ny.gov>; Schultheis, John <jschultheis@kingston-ny.gov>

**Subject: Riverview Baptist Church** 

The Rev. Doris Hatcher Schuyler is requesting that parking in front of the entrance to the church at 240 Catherine Street be reserved for members of her congregation with disabilities. She is requesting this on a full time basis, as members arrive and depart every day for activities. There is a parking in the back of the church with a limited number of handicapped spots.

Rev. Hatcher would like to discuss her options in this regard and I have discussed it briefly with John Schulteis.

Respectfully
Steven Schabot

Alderman, Ward 8

PS-GG

From:

Shaut, Andrea

Sent:

Monday, May 16, 2022 2:32 PM

To: Cc: Eric Sturniolo Tinti, Elisa

Subject:

RE: [EXTERNAL EMAIL] Re: 21 Oneil St Project - Handicapped Spot

Hi Eric,

I checked our city code, and 21 O'Neil does not have a designated handicap parking spot. If the Common Council approved it, it would be listed there. Do you have a permit number?

Kindly yours, Andrea

From: Eric Sturniolo [mailto:eric.sturniolo@gmail.com]

Sent: Monday, May 16, 2022 11:54 AM

To: Shaut, Andrea <ashaut@kingston-ny.gov> Cc: Tinti, Elisa <emtinti@kingston-ny.gov>

Subject: Re: [EXTERNAL EMAIL] Re: 21 Oneil St Project - Handicapped Spot

Hi Elisa and Andrea,

I'm getting in touch about an issue from about 2 years ago. My project above got delayed, but we are finally starting construction and hoping to open in October. I'm wondering if the handicapped spot ever got approved, and if not, what I need to do. Thanks in advance, I really appreciate it!

Eric Sturniolo eric.sturniolo@gmail.com 845-641-5193

On Thu, Nov 19, 2020 at 8:35 AM Shaut, Andrea <ashaut@kingston-ny.gov> wrote:

This is perfect!

Elisa - Please include this as a communication for December's Public Safety meeting.

Thank you,

Andrea

From: Eric Sturniolo [mailto:eric.sturniolo@gmail.com]

Sent: Tuesday, November 17, 2020 10:42 AM

To: Shaut, Andrea <ashaut@kingston-ny.gov> Cc: Tinti, Elisa <a href="mailto:emtinti@kingston-ny.gov">emtinti@kingston-ny.gov</a> Subject: Re: [EXTERNAL EMAIL] Re: 21 Oneil St Project - Handicapped Spot</ashaut@kingston-ny.gov>
Hi Andrea, thanks for getting back to me!
I attached my request to this email. It's my first time doing this, so please let me know if you need anything changed. Thanks in advance for your time, I appreciate it!
Eric
845-641-5193
On Tue, Nov 17, 2020 at 8:29 AM Shaut, Andrea <a href="mailto:ashaut@kingston-ny.gov">ashaut@kingston-ny.gov</a> > wrote:
Good morning Eric,
Any request for the Common Council to consider would be made to me. I would then assign it to a committee for deliberation. We would need to know exactly where you are asking for the handicap spot. Please keep in mind that a handicap sign on any city street can be used by anyone who has a handicap permit. It cannot be designated for your business alone.
If you can send me a formal request (cc'ing Elisa Tinti) by 11/25 12pm, I can assign it to Public Safety for 12/23. If the committee approves the request, it would then go to the full Common Council for vote on 1/5. Let me know if you have any questions.
Very Respectfully,
Andrea
From: Eric Sturniolo [mailto:eric.sturniolo@gmail.com] Sent: Thursday, November 12, 2020 11:07 AM

To: Shaut, Andrea <ashaut@kingston-ny.gov>; Tinti, Elisa <a href="mailto:emtinti@kingston-ny.gov">emtinti@kingston-ny.gov&gt; Subject: [EXTERNAL EMAIL] Re: 21 Oneil St Project - Handicapped Spot</a></ashaut@kingston-ny.gov>
Hello, just wanted to quickly follow up. Thanks for your time, I appreciate it!
On Mon, Nov 9, 2020 at 1:38 PM Eric Sturniolo < <a href="mailto:eric.sturniolo@gmail.com">eric.sturniolo@gmail.com</a> > wrote: Hi Andrea, Elisa,
Suzanne Cahill at Planning recommended I reach out. I'm in the process of getting approval for a new craft beer bar at 21 Oneil St. We're going to need to apply for 1 handicapped space in front of the building. Can you tell me where I can mail/email my request? Thanks for your time and let me know if you need any further information! Feel free to email me back here or call my cell anytime at 845-641-5193.
Sincerely,

From: Sent: To: Cc: Subject: Attachments:	Eric Sturniolo <eric.sturniolo@gmail.com> Monday, May 16, 2022 2:41 PM Shaut, Andrea Tinti, Elisa Re: [EXTERNAL EMAIL] Re: 21 Oneil St Project - Handicapped Spot Handicap Spot Letter to Common Council - FINAL.pdf</eric.sturniolo@gmail.com>
Hi Andrea, thanks for getting bout today. I'm not sure if you ca	eack to me so quickly! I don't think it was ever approved, which is why I reached an see the prior emails in this email chain
On 11/17/20 you emailed me: If you can send me a formal request, committee approves the request, any questions.	est (cc'ing Elisa Tinti) by 11/25 12pm, I can assign it to Public Safety for 12/23. If the it would then go to the full Common Council for vote on 1/5. Let me know if you have
I sent the request the same day (a	also attached here). You then replied:
This is perfect!	
Elisa – Please include this as a cor	nmunication for December's Public Safety meeting.
Sent from my iPhone	
On May 16, 2022, at 2:3	32 PM, Shaut, Andrea <ashaut@kingston-ny.gov> wrote:</ashaut@kingston-ny.gov>
Hi Eric,	
	nd 21 O'Neil does not have a designated handicap parking spot. If the Common
	uld be listed there. Do you have a permit number?

Kindly yours,
Andrea
From: Eric Sturniolo [mailto:eric.sturniolo@gmail.com]  Sent: Monday, May 16, 2022 11:54 AM  To: Shaut, Andrea <ashaut@kingston-ny.gov> Cc: Tinti, Elisa <emtinti@kingston-ny.gov> Subject: Re: [EXTERNAL EMAIL] Re: 21 Oneil St Project - Handicapped Spot</emtinti@kingston-ny.gov></ashaut@kingston-ny.gov>
Hi Elisa and Andrea,
I'm getting in touch about an issue from about 2 years ago. My project above got delayed, but we are finally starting construction and hoping to open in October. I'm wondering if the handicapped spot ever got approved, and if not, what I need to do. Thanks in advance, I really appreciate it!
Eric Sturniolo
eric.sturniolo@gmail.com
845-641-5193
On Thu, Nov 19, 2020 at 8:35 AM Shaut, Andrea <ashaut@kingston-ny.gov> wrote:</ashaut@kingston-ny.gov>
This is perfect!
Elisa – Please include this as a communication for December's Public Safety meeting.
Thank you,

From: Eric Sturniolo [mailto:eric.sturniolo@gmail.com]

Sent: Tuesday, November 17, 2020 10:42 AM
To: Shaut, Andrea <a href="mailto:shaut@kingston-ny.gov">ashaut@kingston-ny.gov</a>

Andrea

Cc: Tinti, Elisa <emtinti@kingston-ny.gov>

Subject: Re: [EXTERNAL EMAIL] Re: 21 Oneil St Project - Handicapped Spot

Hi Andrea, thanks for getting back to me!

I attached my request to this email. It's my first time doing this, so please let me know if you need anything changed. Thanks in advance for your time, I appreciate it!

Eric

845-641-5193

On Tue, Nov 17, 2020 at 8:29 AM Shaut, Andrea <ashaut@kingston-nv.gov> wrote:

Good morning Eric,

Any request for the Common Council to consider would be made to me. I would then assign it to a committee for deliberation. We would need to know exactly where you are asking for the handicap spot. Please keep in mind that a handicap sign on any city street can be used by anyone who has a handicap permit. It cannot be designated for your business alone.

If you can send me a formal request (cc'ing Elisa Tinti) by 11/25 12pm, I can assign it to Public Safety for 12/23. If the committee approves the request, it would then go to the full Common Council for vote on 1/5. Let me know if you have any questions.

Very Respectfully,

Andrea

From: Eric Sturniolo [mailto:eric.sturniolo@gmail.com]

Sent: Thursday, November 12, 2020 11:07 AM

To: Shaut, Andrea <ashaut@kingston-ny.gov>; Tinti, Elisa <emtinti@kingston-ny.gov>

Subject: [EXTERNAL EMAIL] Re: 21 Oneil St Project - Handicapped Spot

Hello, just wanted to quickly follow up. Thanks for your time, I appreciate it!
On Mon, Nov 9, 2020 at 1:38 PM Eric Sturniolo <eric.sturniolo@gmail.com> wrote:</eric.sturniolo@gmail.com>
Hi Andrea, Elisa,
Suzanne Cahill at Planning recommended I reach out. I'm in the process of getting approval for a new craft beer bar at 21 Oneil St. We're going to need to apply for 1 handicapped space in front of the building. Can you tell me where I can mail/email my request? Thanks for your time and let me know if you need any further information! Feel free to email me back here or call my cell anytime at 845-641-5193.
Sincerely,

ATTENTION: Uns email came from an external source. Do not open attachments or click on tacks from unknown senders o unexpected emails.

Eric Sturniolo


Eric Sturniolo ERS Real Estate Holding, LLC 21 Oneil Street Kingston, NY 12401

November 11, 2020

**Kingston Common Council** 

#### To Whom It May Concern:

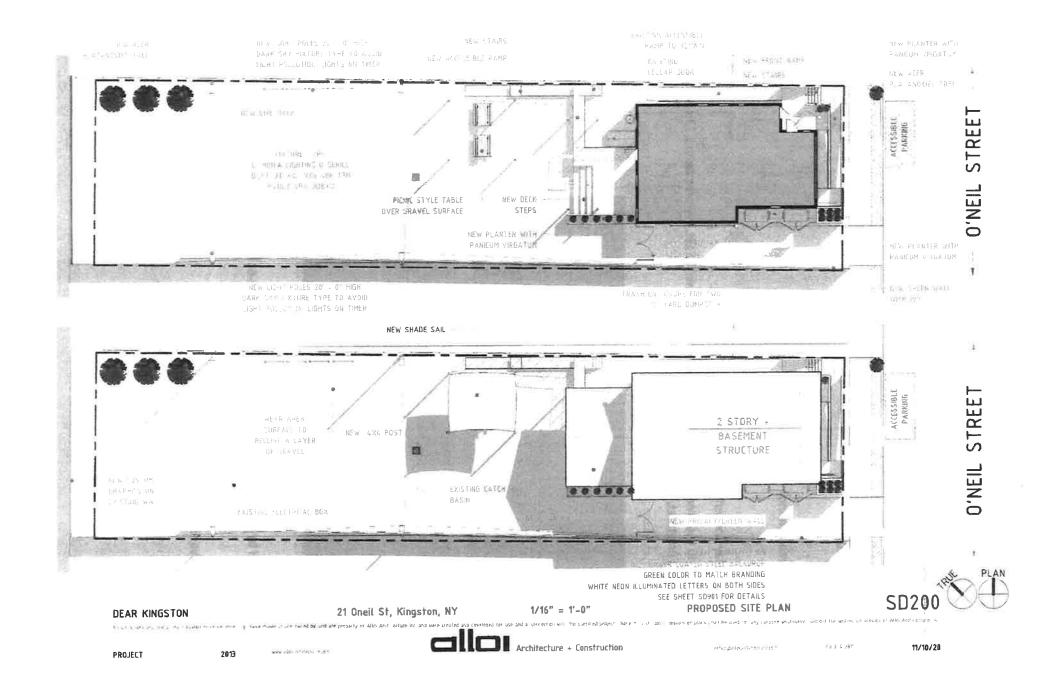
I am currently in the process of opening a beer garden at 21 Oneil Street. I am requesting 1 handicap space, located on-street, directly in front of the building:



I can be reached by email at eric.sturniolo@gmail.com or at 845-641-5193.

Thank you in advance for your time and consideration,

**Eric Sturniolo** 



PS+GG)

From:

Schultheis, John

Sent:

Wednesday, June 01, 2022 4:58 PM

To:

Shaut, Andrea; Muhammad, Naimah; Tinti, Elisa

Cc:

Norman, Edward

Subject:

RE: Communication

#### I suggest the location should read:

"no parking on the west side of Railroad Avenue from a point 50-ft northeast of the intersection with Fashion Lane to the end of the street"

This would leave enough room for 1 car to park on that side of the road close to Fashion Lane, while keeping the needed clearance from the curb cut for the solid waste collection vehicle.

#### Thank you,

John M. Schultheis, P.E.
City Engineer
City of Kingston
Engineering Department
City Hall
420 Broadway
Kingston, New York 12401
m) 845-416-0026 (no texts to this number please)
o) 845-334-3967

#### jschultheis@kingston-ny.gov

From: Shaut, Andrea

Sent: Wednesday, June 1, 2022 3:23 PM

To: Muhammad, Naimah <Ward5@kingston-ny.gov>; Tinti, Elisa <emtinti@kingston-ny.gov>

Cc: Norman, Edward <enorman@kingston-ny.gov>; Schultheis, John <jschultheis@kingston-ny.gov>

Subject: RE: Communication

#### Good afternoon,

Ed or John – can you help Naimah out with a location of the spot she is looking for a "No Parking" sign? I sent you the pictures in a previous email. We would need it for the committee report, if it passes out of committee, so that the code can reflect the proper location. No rush on this – I'm assigning it to June's Public Safety committee meeting.

Thank you, Andrea

From: Muhammad, Naimah

Sent: Wednesday, June 1, 2022 2:31 PM

To: Shaut, Andrea <ashaut@kingston-ny.gov>; Tinti, Elisa <emtinti@kingston-ny.gov>

Subject: Re: Communication

Hi President Shaut and Elisa,

I am having trouble with an address because I am assuming there is not a specific address more of a location. I believe that is why Family Inn sent photos. Please let me know what I should do or what info I should obtain due to this.

Family Inn address is 38 Thomas St.

From: Shaut, Andrea

Sent: Wednesday, June 1, 2022 7:02 AM

To: Tinti, Elisa

Cc: Muhammad, Naimah Subject: FW: Communication

Good morning Elisa,

Can you add this communication to my folder? I am still waiting Alderwoman Muhammad to get back to me with a specific address, but I will plan on adding that when it is received.

Thank you, Andrea

From: Muhammad, Naimah

Sent: Tuesday, May 24, 2022 5:06 PM

To: Shaut, Andrea <ashaut@kingston-ny.gov>

Subject: Communication

Dear President Shaut,

Please accept this message as a communication to be placed on the agenda of the appropriate committee.

Family Inn is requesting a "No parking sign" on Greenkill Avenue due to cars parking too close to their entrance of their driveway and Waste Management is unable to pick up their garbage. Here is the email below for more context. I have provided photos.

The address of the Family Inn is 38 Thomas Street, however most people park their vehicles at the end of Greenkill Avenue. The issue with this, is that if someone parks too close to the entrance of our driveway on Greenkill Avenue, Waste Management cannot enter in order to pick up garbage from our dumpster. We share the dumpster with Darmstadt Shelter. Since two programs utilize the dumpster, it is very important that it gets emptied twice a week. We can not overfill it because then we receive fines.

Attached are pictures of the location where we would like to have a "No Parking" sign placed. Currently we have cones there, but more often than not, someone moves them. If you have any questions or concerns or need more information from me please let me know!

From:

Shaut, Andrea

Sent:

Wednesday, June 01, 2022 3:23 PM

To:

Muhammad, Naimah; Tinti, Elisa

Cc:

Norman, Edward; Schultheis, John

Subject:

**RE:** Communication

#### Good afternoon,

Ed or John – can you help Naimah out with a location of the spot she is looking for a "No Parking" sign? I sent you the pictures in a previous email. We would need it for the committee report, if it passes out of committee, so that the code can reflect the proper location. No rush on this – I'm assigning it to June's Public Safety committee meeting.

Thank you, Andrea

From: Muhammad, Naimah

Sent: Wednesday, June 1, 2022 2:31 PM

To: Shaut, Andrea <ashaut@kingston-ny.gov>; Tinti, Elisa <emtinti@kingston-ny.gov>

Subject: Re: Communication

Hi President Shaut and Elisa,

I am having trouble with an address because I am assuming there is not a specific address more of a location. I believe that is why Family Inn sent photos. Please let me know what I should do or what info I should obtain due to this.

Family Inn address is 38 Thomas St.

From: Shaut, Andrea

Sent: Wednesday, June 1, 2022 7:02 AM

To: Tinti, Elisa

Cc: Muhammad, Naimah Subject: FW: Communication

Good morning Elisa,

Can you add this communication to my folder? I am still waiting Alderwoman Muhammad to get back to me with a specific address, but I will plan on adding that when it is received.

Thank you, Andrea

From: Muhammad, Naimah

Sent: Tuesday, May 24, 2022 5:06 PM

To: Shaut, Andrea <ashaut@kingston-ny.gov>

Subject: Communication

#### Dear President Shaut,

Please accept this message as a communication to be placed on the agenda of the appropriate committee.

Family Inn is requesting a "No parking sign" on Greenkill Avenue due to cars parking too close to their entrance of their driveway and Waste Management is unable to pick up their garbage. Here is the email below for more context. I have provided photos.

The address of the Family Inn is 38 Thomas Street, however most people park their vehicles at the end of Greenkill Avenue. The issue with this, is that if someone parks too close to the entrance of our driveway on Greenkill Avenue, Waste Management cannot enter in order to pick up garbage from our dumpster. We share the dumpster with Darmstadt Shelter. Since two programs utilize the dumpster, it is very important that it gets emptied twice a week. We can not overfill it because then we receive fines.

Attached are pictures of the location where we would like to have a "No Parking" sign placed. Currently we have cones there, but more often than not, someone moves them. If you have any questions or concerns or need more information from me please let me know!

From:

Muhammad, Naimah

Sent:

Wednesday, June 01, 2022 2:31 PM

To:

Shaut, Andrea; Tinti, Elisa

Subject:

Re: Communication

Hi President Shaut and Elisa,

I am having trouble with an address because I am assuming there is not a specific address more of a location. I believe that is why Family Inn sent photos. Please let me know what I should do or what info I should obtain due to this.

Family Inn address is 38 Thomas St.

From: Shaut, Andrea

Sent: Wednesday, June 1, 2022 7:02 AM

To: Tinti, Elisa

Cc: Muhammad, Naimah Subject: FW: Communication

Good morning Elisa,

Can you add this communication to my folder? I am still waiting Alderwoman Muhammad to get back to me with a specific address, but I will plan on adding that when it is received.

Thank you, Andrea

From: Muhammad, Naimah

Sent: Tuesday, May 24, 2022 5:06 PM

To: Shaut, Andrea <ashaut@kingston-ny.gov>

Subject: Communication

Dear President Shaut,

Please accept this message as a communication to be placed on the agenda of the appropriate committee.

Family Inn is requesting a "No parking sign" on Greenkill Avenue due to cars parking too close to their entrance of their driveway and Waste Management is unable to pick up their garbage. Here is the email below for more context. I have provided photos.

The address of the Family Inn is 38 Thomas Street, however most people park their vehicles at the end of Greenkill Avenue. The issue with this, is that if someone parks too close to the entrance of our driveway on Greenkill Avenue, Waste Management cannot enter in order to pick up garbage from our dumpster. We share the dumpster with Darmstadt Shelter. Since two programs utilize the dumpster, it is very important that it gets emptied twice a week. We can not overfill it because then we receive fines.

Attached are pictures of the location where we would like to have a "No Parking" sign placed. Currently we have cones there, but more often than not, someone moves them. If you have any questions or concerns or need more information from me please let me know!

### **OLD BUSINESS**



PS/GG

#### Tinti, Elisa

From:

Shaut, Andrea

Sent:

Tuesday, March 29, 2022 10:21 PM

To:

Tinti, Elisa

Subject:

FW: [EXTERNAL EMAIL] Fwd: Stop signs

Hi Elisa,

Can you add this to my communications folder? It was accidentally sent to my personal email.

Thank you! Andrea

From: Andrea Shaut [mailto:andishaut@gmail.com]

Sent: Tuesday, March 29, 2022 10:18 PM
To: Shaut, Andrea <ashaut@kingston-ny.gov>
Subject: [EXTERNAL EMAIL] Fwd: Stop signs

----- Forwarded message -----

From: Davis, Tony < tdavis@kingston-ny.gov>

Date: Wed, Mar 16, 2022 at 5:54 PM

Subject: Stop signs

To: Andrea Shaut <a href="mailto:small.com">andishaut@gmail.com</a>>, Schultheis, John <a href="mailto:schultheis@kingston-ny.gov">schultheis@kingston-ny.gov</a>>

I have been approached to consider placing stop signs at the intersection of Wrentham and Hindsdale and Wrentham and Plainfield st.

Andrea, can you please add this to the Public Safety agenda.

Thanks

Sent from my Verizon, Samsung Galaxy smartphone Get <u>Outlook for Android</u>

Andrea Shaut Musician and Public Servant

"Alone we can do so little; together we can do so much." Helen Keller

www.andreashaut.com www.hvceremonymusic.com



PS/66

#### Tinti, Elisa

From:

Hirsch, Michele

Sent:

Tuesday, March 01, 2022 2:39 PM

To:

Shaut, Andrea Tinti, Elisa

Cc: Subject:

Fw: [EXTERNAL EMAIL] Broadway Cycle Track

President Shaut.

Please accept this communication for April's Common Council Meeting.

Thank you.

Michele Hirsch Alderwoman, Ward 9

From: Tanya Garment <tanyagarment@gmail.com>

Sent: Tuesday, March 1, 2022 12:56:15 PM

To: Schultheis, John; Davis, Tony; Hill, Barbara; Olivieri, Michael; Muhammad, Naimah; Hirsch. Michele; Shaut, Andrea

Subject: [EXTERNAL EMAIL] Broadway Cycle Track

Dear Members of the Public Safety and General Government Committee of the Common Council, Engineer Schultheis, and President Shaut,

I am writing to draw your attention to a discussion about the Broadway Streetscape cycle track on the Bike-Friendly Kingston Facebook page.

See here: https://www.facebook.com/groups/bikefriendlykingstonny/permalink/4740383446074187/

In particular, I would like to point to a consensus of opinion, in the BFK FB discussion, of a need for removable bollards between the cycle track and the parking lane on Broadway. I am aware that bollards were discussed during the project development, and ruled out because of snow plowing needs. However, I do not know of the option of REMOVABLE bollards having been discussed.

I am respectfully requesting that the committee review this matter according to the Common Council's <u>policy</u> for proposed traffic and <u>parking control devices</u>, which says that "The City Engineer performs an engineering analysis .... for proposed installations, modifications and removals of traffic and parking control devices. a. The engineering analysis must conform to the requirements of the Manual of Uniform Traffic Control Devices (MUTCD) (see <a href="here">here</a> & <a href

guidance from the National Association of City Transportation Officials (NACTO) and the New York State Department Of Transportation (NYSDOT) <u>Highway DesignManual</u>, as applicable." \*See hyperlinks.

Thank you for your time and attention.

Tanya Garment 102 Wurts Street Kingston, NY 12401





#### **PS/GG Tonight**

1 message

**Schultheis, John** <jschultheis@kingston-ny.gov>
To: Davis, Tony <tdavis@kingston-ny.gov>
Cc: Shaut, Andrea <ashaut@kingston-ny.gov>

Wed, Mar 23, 2022 at 12:35 PM

Hi Tony-

I don't plan to attend tonight's meeting.

Regarding old business item for Golden Hill I can offer an update:

The City's consultant prepared a review letter of the developer's traffic study. The letter is attached and was also provided to the Planning Board and is posted for public viewing. We expect that the developer may provide a revised traffic study which addresses these comments in the near future. The City's consultant would then review any revised material and provide us with their findings.

If you or any other aldermen have questions about Golden Hill please contact me or Sue Cahill in Planning.

Thank you,

John M. Schultheis, P.E.

City Engineer

City of Kingston

**Engineering Department** 

City Hall

420 Broadway

Kingston, New York 12401

m) 845-416-0026 (no texts to this number please)

o) 845-334-3967

jschultheis@kingston-ny.gov



March 16, 2022

Suzanne Cahill Planning Director City of Kingston 420 Broadway Kingston, NY 12401

Re: Golden View Traffic Impact Study Review

Golden Hill Drive, City of Kingston, Ulster County, NY

Dear Ms. Cahill:

Greenman-Pedersen Inc. (GPI) has performed a technical review of the above referenced traffic impact study on behalf of the City. The report was well written and comprehensive, but there were some items we would like addressed before we can validate the report conclusions. GPI's comments detailing the findings of our initial review and outlining the additional information necessary to complete our final review is as follows:

- 1. The Golden View development is proposed to be a 164-unit low-rise housing development, with 80 units reserved for senior housing, and a daycare for 30 students. The development is located off of Golden Hill Drive, within the City of Kingston. This development is being constructed on the site of an existing vacant building, which will be demolished, and the study does not attempt to take credit for any previously approved trips that may have been generated by that existing building, making the study's analysis reasonably conservative. The project is expected to be complete by 2024.
- 2. The traffic count data was reviewed and the time frames of the counts are reasonable, as is the 18% traffic adjustment to account for the impacts of the COVID-19 pandemic on current traffic volumes and the 2% annual background traffic growth.
- 3. The traffic study states that there are no sidewalks along Boulevard or crosswalks at the Boulevard and Golden Hill Dr intersection. This statement is incorrect as the recent Empire State Trail construction added some of these elements. Text should be updated to reflect current configuration.
- 4. The most significant crash type in the study area is animal hits, and no other crash pattern was documented. The crash history does not appear to indicate a safety issue at the Boulevard at Golden Hill Dr intersection; however, it should be noted that this data does not capture near miss incidents that may have occurred (as a result of limited sight distance), or the potential for future crash types that involve pedestrian and bicycle activity, which is expected to increase with the new development.
- 5. Trip generation for the site was based on 84 units of low-rise multi-family housing, 80 units of senior adult multi-family housing and a 30 student daycare. The trip generation looks accurate for that land use breakdown. However, the senior housing land use generates significantly fewer trips than the standard low-rise multi-family. Are there assurances in place that would require 80 units of the complex to be senior housing? To be conservative, we would like to see the trip generation and analysis conducted for all 164 units being low-rise multi-family housing, or have documentation submitted that guarantees the senior housing portion couldn't be converted to something else. The trip generation calculations include a 20% internal capture credit, what is the justification for that percentage? It is agreed that 20% is likely reasonable, given the land uses on-site, but a justification should be referenced if possible.
- 6. The level of service for the existing and build conditions appears accurate for the current trip generation and the reported levels of service are within acceptable levels. However, new analysis with trip generation as discussed in Comment 4 above should be submitted for verification.

- 7. The 85<sup>th</sup> percentile travel speed along Boulevard (NY Route 32) is reported to be 42 mph based on NYSDOT data (no specific location or other information provided). Given that this speed is significantly above the posted speed limit of 30 mph, and it is used to identify sight distance requirements and warranting conditions, this speed should be verified per direction through radar speed study at the intersection before it is validated. Speed study should include speed readings (minimum of 30 readings per direction per timeframe) during both the AM and PM timeframes on two separate days (total of 4 separate data sets per direction). Only vehicles at free-flow speed should be included (no vehicles within platoons or slowing down to turn) and readings should only be taken on good weather days.
- 8. Available sight distance appears generally consistent with a review performed using Google Street View photography; however, NYSDOT Drawings for 8EST.04 suggests that there may only be 233 feet of sight distance to the south, instead of the 275' noted. It is requested than the exact sight distance be reexamined and confirmed in the field. Sight distance looking north is more than adequate, but sight distance to the south is at least 50 feet less than the required stopping sight distance for 42 mph, which makes verification of the travel speeds even more important. It is believed that an "intersection ahead" warning sign on the northbound approach would not be sufficient to lower speeds and reduce the crash potential at the intersection. Other options should be considered to improve sight distance and reduce crash risk. These options could include traffic calming measures (possibly a speed feedback sign) to reduce travel speeds, or geometric improvements (possibly cutting down adjacent hill) to increase available sight distance. The crash analysis does not indicate a current safety issue resulting from the limited sight distance, but increased traffic and pedestrian activity at the intersection does make it a concern.
- For the traffic signal warrant analysis conducted for Boulevard and Golden Hill Dr, it is unclear where
  the 16-hour traffic volume data was obtained. This data should be provided. Additionally, the
  results of the analysis are highly dependent on travel speed information, so results cannot be
  verified without that data.
- 10. Concerning the Glen Street connection closure analysis, the origin-destination data to estimate the traffic diversions was confusing and did not appear to match the number of diverted trips used in the analysis. This data should be clarified and re-analysis should be performed, as needed. The status of this connection is an important issue that should be resolved before SEQR approval is granted.
- 11. Because of sight distance concerns at the Boulevard and Golden Hill Dr intersection, there is a significant public concern that traffic from the new development will utilize Glen Street, even if travel time is a little longer. Further discussion and analysis should be included to address this concern.
- 12. Pedestrian and bicycle activity is expected to increase with the addition of this development and the expanded bus depot. More discussion should be provided concerning pedestrian & bicycle traffic, especially at the Boulevard and Golden Hill Dr intersection. There is a bus stop opposite the Golden Hill Dr approach and with increased traffic from the new development and limited sight distance, pedestrian crossings at this location is a concern and should be addressed.

Once the additional information listed above is provided or clarified, GPI will be able to provide a final assessment of the traffic study. If you have any questions, please call me (518) 898-9554 or at <a href="mailto:mwieszchowski@gpinet.com">mwieszchowski@gpinet.com</a>.

Best Regards,

**GPI | GREENMAN-PEDERSEN INC.** 

Michael R. Wieszchowski, P.E., PTOE

Vice President | Director of Traffic Engineering

c. John Schultheis, City Engineer